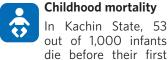
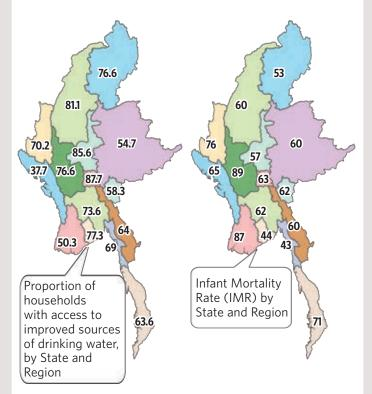
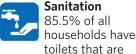
Drinking water
76.6% of all
household's main
source of drinking
water is classified as an
improved water source. At
the Union level it is lower at
69.5%.

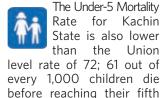


out of 1,000 infants die before their first birthday (Infant Mortality Rate IMR) which is lower than the Union level IMR of 62.





classified as improved sanitation facilities, at the Union level the figure is lower at 74.3%.



Life expectancy

birthday.



A person in Kachin State lives on average until the age of 68.9 years, higher than the Union life expectancy of 66.8 years.



Housing amenities

30.3% of households use electricity as their main source of energy for lighting; there are wide disparities between State/Region and urban and rural areas. At the Union level it is 32.4%.



72.8% of households use firewood as their main source of energy for cooking. At the Union level it is 69.2%.





The Main Census Results
can be downloaded at:
www.dop.gov.mm
or http://myanmar.unfpa.org/census

2014 Myanmar Population and Housing Census

A Changing Population: Kachin State Figures at a Glance

May 2015



Kachin State Figures at a Glance

Population (March 2014)

Total 1,689,441¹

Male 878,384 (52%) Female 811,057 (48%)

Sex ratio 108 males per 100 females

Urban 592,368 (36%) Rural 1,050,473 (64%)

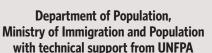
% of total population 3.3%

Population Density 19 persons per Km²

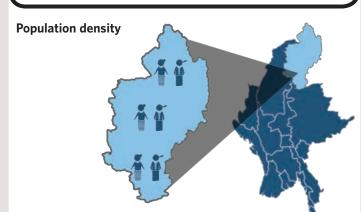
1 The total population figures include both the enumerated population and the estimated population (46,600) that was not counted during the Census.







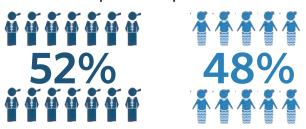
How has the population of Kachin State changed between 1973, 1983 and 2014? 2014 1,689,441 1983 904,794 1973 737,939 The population of Kachin State ranks tenth in size compared



with other States/Regions in the country.

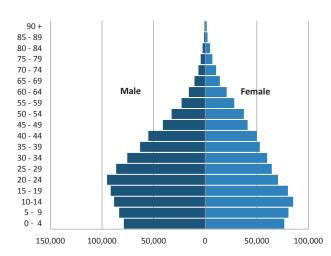
The population density of Kachin State in March 2014 was 19 persons per Km, far lower than the Union level population density of 76 persons per Km. It is the second least densely populated State/Region in the country.

Population composition



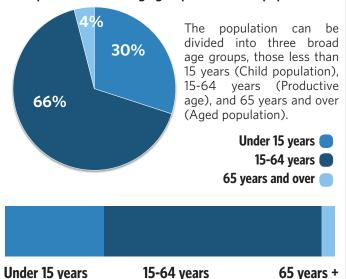
52% of the population are male and 48% are female.

Population Pyramid of Kachin State, 2014



The population pyramid for Kachin State in 2014 has a narrow base; in line with the pyramids of most of the other States/Regions in the country. It illustrates declining birthrates, but bulges between the ages of 10 and 39.

Proportion of broad age groups in the total population



Dependency Ratio

492,879

In Kachin State the Total Dependency Ratio was 51.5 in 2014. The dependency ratio measures the pressure on the productive population. The Total Dependency Ratio is lower than at the Union Level which was 52.5 in 2014.

1.084.096





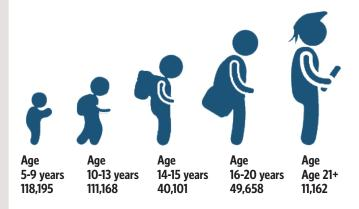
Literacy

Out of 919,246 people aged fifteen years and over, 842,602 reported that they were able to read and write. The literacy rate for Kachin State is 91.7%, higher than the Union literacy rate of 89.5%. Literacy rates are higher for males (94.1%) than females (89.4%).



School attendance

Out of 1,228,913 persons aged 5 years and above, and living in conventional households, 330,284 are currently in school.





Labour force participation rate

67.2% of all people who are of working age (15-64) were in the labour force. The proportion of males in the labour force is significantly higher (85.7%) than females (45.9%).



Housing conditions

83.3% of households in Kachin State own their house.



65.866